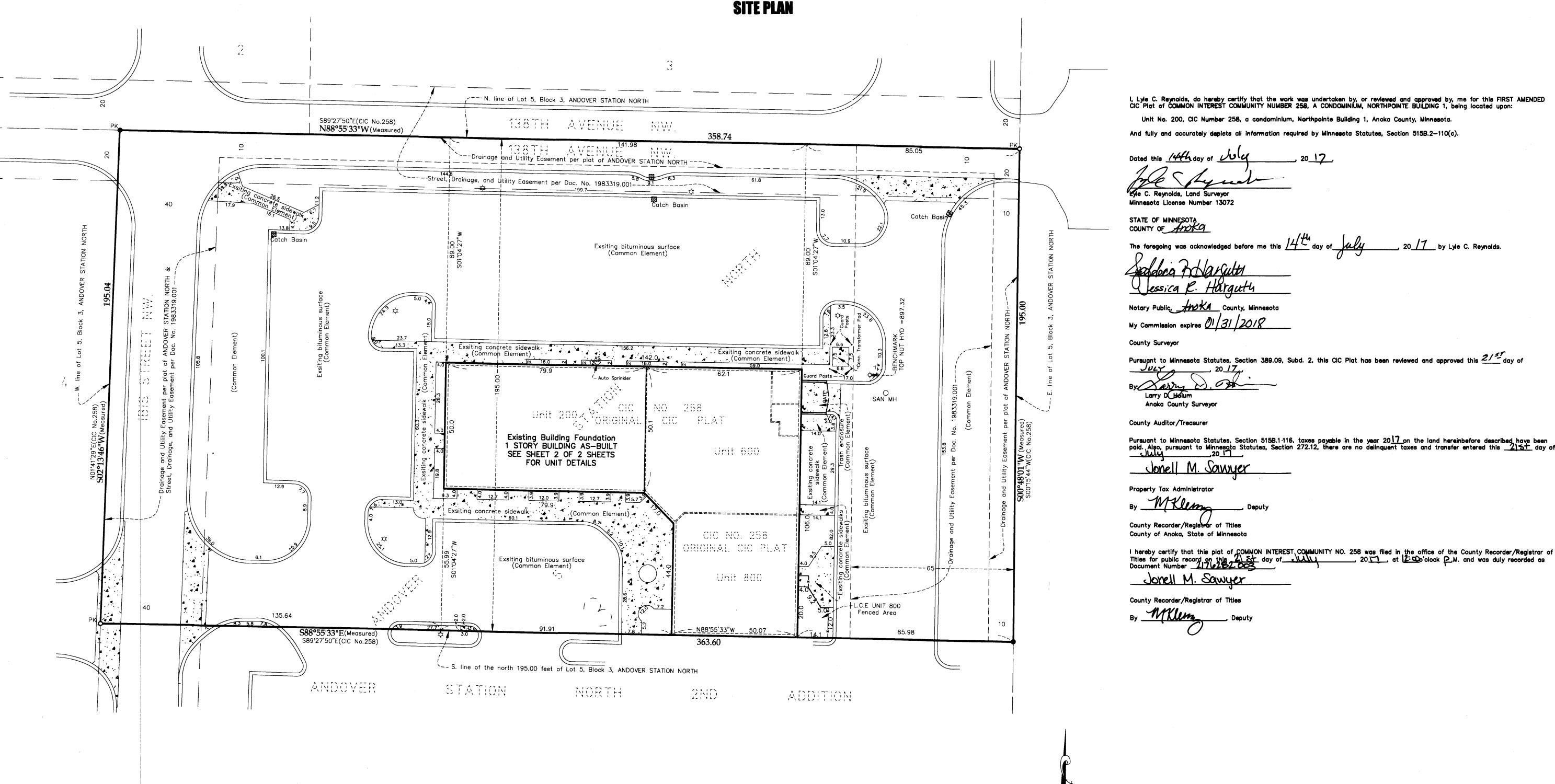
COMMON INTEREST COMMUNITY NUMBER 258

A CONDOMINIUM NORTHPOINTE BUILDING 1 FIRST AMENDED CIC PLAT

SITE PLAN

THIS FIRST AMENDED COMMON INTEREST COMMUNITY PLAT IS PART OF THE DECLARATION RECORDED AS DOCUMENT NUMBER 2176282 003 ON THIS 215+ DAY OF ____ 20_____

> CITY OF ANDOVER **COUNTY OF ANOKA** SEC. 34, T. 32, R. 24



Denotes existing light pole L.C.E. Denotes Limited Common Element

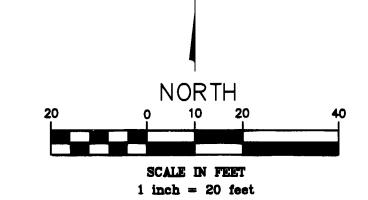
PK Denotes found "PK" monument.

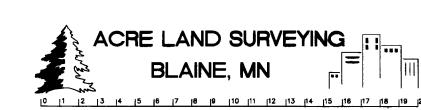
• Denotes found iron monument.

For the purposes of this plat, the north line of Lot 5, Block 3, Andover Station North, Anoka County, Minnesota is assumed to bear North 88 degrees 55 minutes 33 seconds West.

PK O Denotes set "PK" monument. ODenotes 1/2 inch by 14 inch iron monument set and marked by L.S. No. 13072. **BENCH MARK**

Top Nut Hydrant on E. side of Existing Building on the North 195 feet of Lot 5, Block 3, ANDOVER STATION NORTH. Elevation = 897.32 feet (N.G.V.D. 1929)

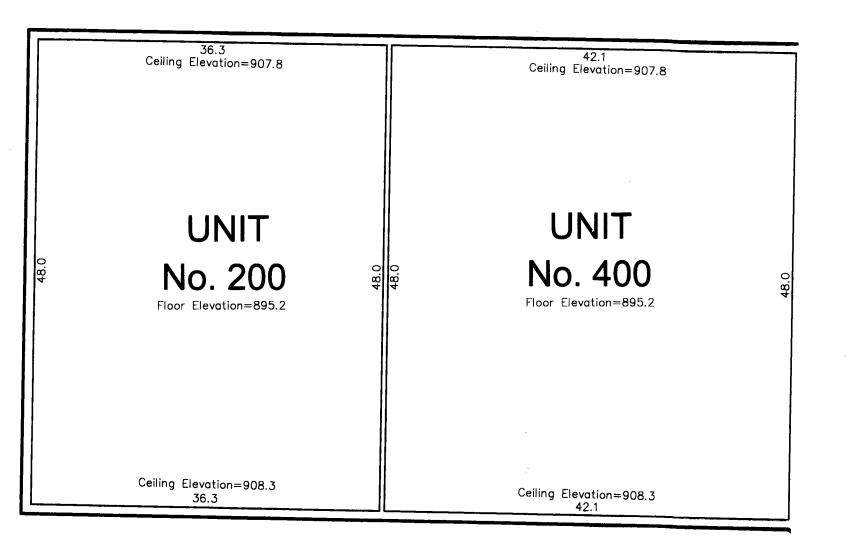


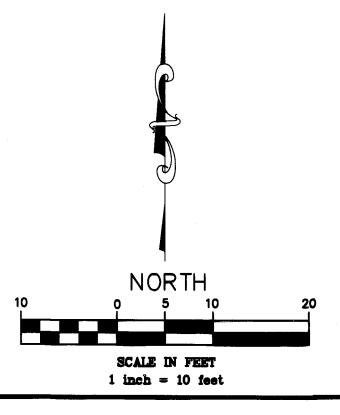


COMMON INTEREST COMMUNITY NUMBER 258

A CONDOMINIUM
NORTHPOINTE BUILDING 1
FIRST AMENDED CIC PLAT

FIRST LEVEL



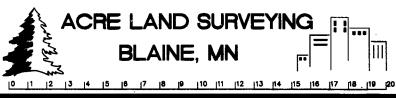


UNIT DETAIL (AS-BUILT)

Elevations shown are referred to a Benchmark as noted on Sheet 1 of 2 Sheets.

All units of measure (Dimensions) are shown in feet and tenths of a foot.

all interior dimensions and elevations are measured to the unfinished surface of the wall studs, block walls and floors, and to the bottom of the roof trusses, and are shown in feet and tenths of a foot.



CITY OF ANDOVER

COUNTY OF ANOKA

SEC. 34, T. 32, R. 24