KNOW ALL MEN BY THESE PRESENTS: That Tradition Development, LLC, a Minnesota Limited Liability Company, owner and proprietor of the following described property situated in the County of Anoka, State of Minnesota, to wit:

OUTLOT K, CLUB WEST, Anoka County, Minnesota.

and Centex Homes, a Nevada general partnership, owner and proprietor of the following described property situated in the County of Anoka. State of Minnesota, to wit:

OUTLOT L, CLUB WEST, Anoka County, Minnesota.


Have caused the same to be surveyed and platted as CLUB WEST FIFTH ADDITION and do hereby donate and dedicate to the public for public use forever the streets, avenues, court and also dedicate the easements for drainage and utility purposes only. In witness whereof said Tradition Development, LLC, a Minnesota Limited Liability Company, has caused these presents to be signed by its proper officer this <u>191</u> day of <u>Systemater</u>, 2002, and also in witness whereof said Centex Homes, a Nevada general partnership, has caused these presents to be signed by its managing general partner this **122** day of **Sergence**, 2002.

TRADITION DEVELOPMENT, LLC 1 um Thomas Jacob Enabel as Chief

CENTEX HOMES By: Centex Real Estate Corporation Its Managing General Partner,

A wood Filmin Scott J. Richter as Division President

The foregoing instrument was acknowledged before me this <u>26</u> day of <u>September</u>, 2002, by Thomas Jacob Enabek, as chief manager of Tradition Development, LLC, a Minnesota Limited Liability Company, on behalf of said company.



Nolly Cathence Cape Notary Public, Henefin County, Minnesota

STATE OF MINNESOTA COUNTY OF HENNERIN

STATE OF MINNESOTA COUNTY OF HEMAPPIN

My Commission Expires January 31, 2005

The foregoing instrument was acknowledged before me this day of <u>September</u>, 2002 by Scott J. Richter, as Division President of Centex Real Estate Corporation, a Nevada corporation, the managing general partner of Centex Homes, a Nevada general partnership, on behalf of the partnership.

KATHERINE A. F. STRELNIEKS NOTARY PUBLIC - MINNESOTA My Comm. Expires Jan. 31, 2005

K. Strefnicks Notary Public, <u>Arver</u> County, Minnesota My Commission Expires January 31, 2005

I hereby certify that I have surveyed and platted the property described on this plat as CLUB WEST FIFTH ADDITION; that this plat is a correct representation of the survey; that all distances are correctly shown on the plat in feet and hundredths of a foot; that all monuments have been correctly placed in the ground as shown or will be placed as required by the local governmental unit; that the outside boundary lines are correctly designated on the plat; and that there are no wetlands, in accordance with section 505.02 Subdivision 1, or public highways to be designated other than as shown.

ene Terrence E. Rothenbacher, Land Surveyor Minnesota License Number 20595

STATE OF MINNESOTA COUNTY OF ANOKA

The foregoing instrument was acknowledged before me this <u>1649</u> day of <u>SEPTEMBER</u>, 2002, by Terrence E. Rothenbacher, Land Surveyor, Minnesota License No. 20595.

CHRISTOPHER E SHARP NOTARY PUBLIC MY COMM. EXP. 01/31/2005

Notary Public, ANOKA County, Minnesota

evidenced by a 1/2 inch by 14 inch iron pipe marked by RLS 20595.

My Commission Expires January 31, 2005

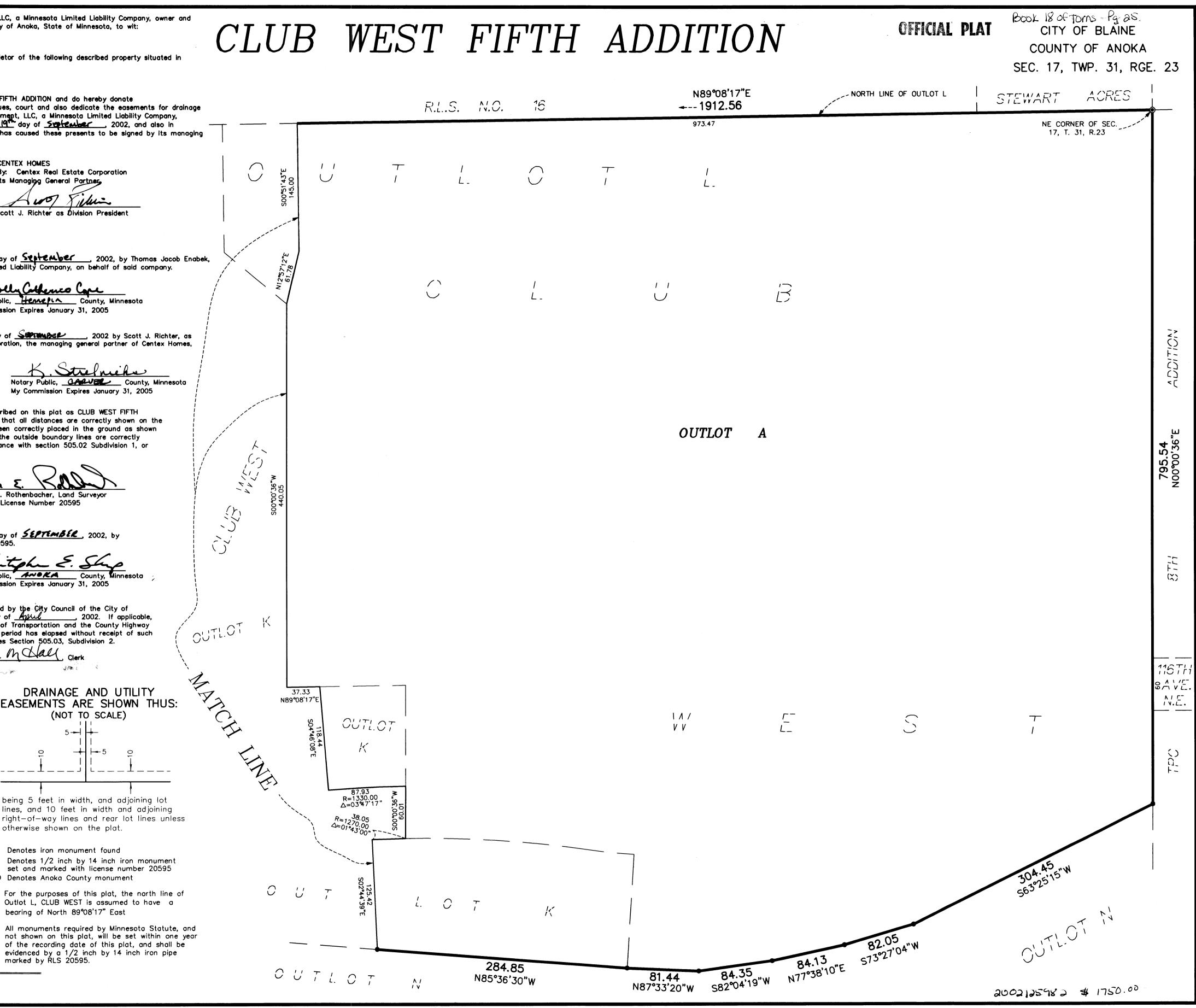
BLAINE, MINNESOTA

This plat of CLUB WEST FIFTH ADDITION was approved and accepted by the City Council of the City of Blaine, Minnesota, at a regular meeting thereof held this <u>187</u> day of <u>Apple</u>, 2002. If applicable, the written comments and recommendations of the Commissioner of Transportation and the County Highway Engineer have been received by the City or the prescribed 30 day period has elapsed without receipt of such comments and recommendations, as provided by Minnesota Statutes Section 505.03, Subdivision 2.


By Jan M Hall Clerk By Jan Veran 1 Par 1 2002. DRAINAGE AND UTILITY EASEMENTS ARE SHOWN THUS: (NOT TO SCALE) 5-0F TITLES 409948 75 being 5 feet in width, and adjoining lot रे **ISTRAR** lines. and 10 feet in width and adjoining right-of-way lines and rear lot lines unless otherwise shown on the plat. ି ଥି **ö** " Denotes iron monument found XHCS STATE -0-O Denotes 1/2 inch by 14 inch iron monument set and marked with license number 20595 . Denotes Anoka County monument GRAPHIC SCALE For the purposes of this plat, the north line of Outlot L, CLUB WEST is assumed to have a bearing of North 89°08'17" East All monuments required by Minnesota Statute, and (IN FEET) not shown on this plat, will be set within one year 1 inch = 60 ft.

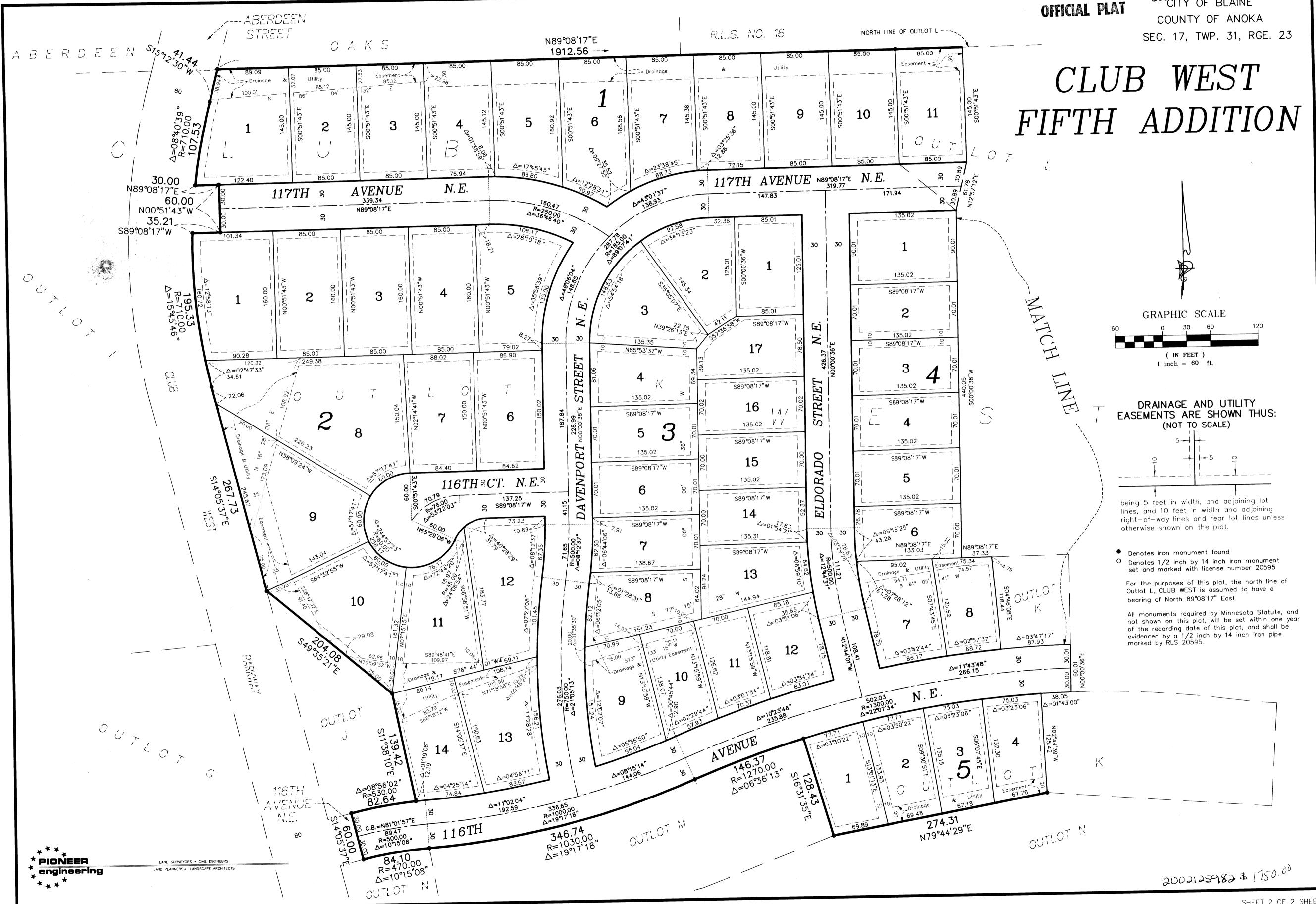
* * * * * PIONEER LAND SURVEYORS . CIVIL ENGINEERS engineering LAND PLANNERS . LANDSCAPE ARCHITECTS ****

WEST FIFTH ADDITION



SHEET 1 OF 2 SHEETS





BOOK 18 OF BLAINE