## PARKSIDE SECOND ADDITION

CITY OF COON RAPIDS, COUNTY OF ANOKA

KNOW ALL PERSONS BY THESE PRESENTS: That Laukka-Williams Parkside, a Minnesota general partnership, owner and proprietor, and Laukka & Associates, Inc. a Minnesota corporation, mortgagee, and Third Williams Financial Corporation, a Minnesota corporation, mortgagee, of the following described land situated in the County of Anoka, State of Minnesota, to wit:

Outlot C, Parkside First Addition, according to the plat thereof, files of the Registrar of Titles, Anoka County, Minnesota.

have caused the same to be surveyed and platted as PARKSIDE SECOND ADDITION and do hereby donate and dedicate to the public for public use forever the avenue, lane, streets and the drainage and utility easements as shown on the plat.

In witness whereof said Laukka-Williams Parkside, a Minnesota general partnership has caused these presents to be signed by L. A. Laukka Development Co., a Minnesota corporation, a 

Signed: LAUKKA-WILLIAMS PARKSIDE

A Minnesota general partnership

L. A. LAUKKA DEVELOPMENT CO. A Minnesota corporation, general partner

Lawrence A. Laukka, President

SECOND WILLIAMS FINANCIAL CORPORATION A Minnesota corporation, general partner

Signed: LAUKKA & ASSOCIATES, INC. A Minnesota corporation

human a lande Lawrence A. Laukka, President

THIRD WILLIAMS FINANCIAL CORPORATION A Minnesota corporation


STATE OF MINNESOTA

COUNTY OF Henneyin

The foregoing instrument was acknowledged before me this 15th day of

Nay, 1985, by Lawrence A. Laukka, President of L. A. Laukka

Development Co., a Minnesota corporation, on behalf of said corporation, general partner of Laukka-Williams Parkside, a Minnesota general partnership, on behalf of said partnership.



My Commission Expires January 17, 199/

COUNTY OF Hennepin

The foregoing instrument was acknowledged before me this 15 day of

May, 1985, by M.W. McCarthy, President of

Second Williams Financial Corporation, a Minnesota corporation, on behalf of said corporation,

general partner of Laukka-Williams Parkside, a Minnesota general partnership, on behalf of said partnership.



My Commission Expires January 17, 1991

COUNTY OF HEAREPIR

The foregoing instrument was acknowledged before me this delay of the foregoing instrument was acknowledged before me this delay of the foregoing instrument was acknowledged before me this delay of the foregoing instrument was acknowledged before me this delay of the foregoing instrument was acknowledged before me this delay of the foregoing instrument was acknowledged before me this delay of the foregoing instrument was acknowledged before me this delay of the foregoing instrument was acknowledged before me this delay of the foregoing instrument was acknowledged before me this delay of the foregoing instrument was acknowledged before me this delay of the foregoing instrument was acknowledged before me this delay of the foregoing instrument was acknowledged before me this delay of the foregoing instrument was acknowledged before me this delay of the foregoing instrument was acknowledged before me this delay of the foregoing instrument was acknowledged before me this delay of the foregoing instrument was acknowledged before me the foregoing in the foregoing instrument was acknowledged before me the foregoing instrument was acknowledged by the foregoing Associates, Inc., a Minnesota corporation, on behalf of the



The foregoing instrument was acknowledged before me this 5 day of May, 1985, by M. W. McCarty President of Third Williams Financial Corporation, a Minnesota corporation on behalf of the corporation.



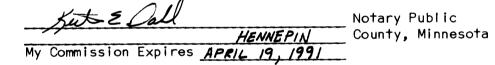
Notary Public County, Minnesota My Commission Expires January 17, 1991

I hereby certify that I have surveyed and platted the property described on this plat as PARKSIDE SECOND ADDITION; that this plat is a correct representation of said survey; that the distances are correctly shown on said plat in feet and hundredths of a foot: that all monuments have been correctly placed in the ground as shown on said plat; that the outside boundary lines are correctly designated on said plat; and that there are no wetlands or public highways to be designated other than as shown thereon.

Minnesota Registration No. 12682

COUNTY OF HENNEPIN

The foregoing instrument was acknowledged before me this <u>1st</u> day of <u>May</u>, 19<u>85</u>, by Thomas G. Arneson II, Land Surveyor, Minnesota Registration No. 12682.





The plat of PARKSIDE SECOND ADDITION was approved by the Planning and Zoning Commission of the City of Coon Rapids at a regular meeting thereof held this 1711 ay of **March**, 183.

By Drug M. Nalue Chairman

We hereby certify that the City Council of the City of Coon Rapids, Anoka County, Minnesota, duly accepted and approved the plat of PARKSIDE SECOND ADDITION, at a regular meeting thereof held this 5th day of March 1985.


Checked and approved this 6th day of June, 1985.

Alond W. Ohlerson

Anoka County Surveyor


AND TRUTH IN CALL


142257



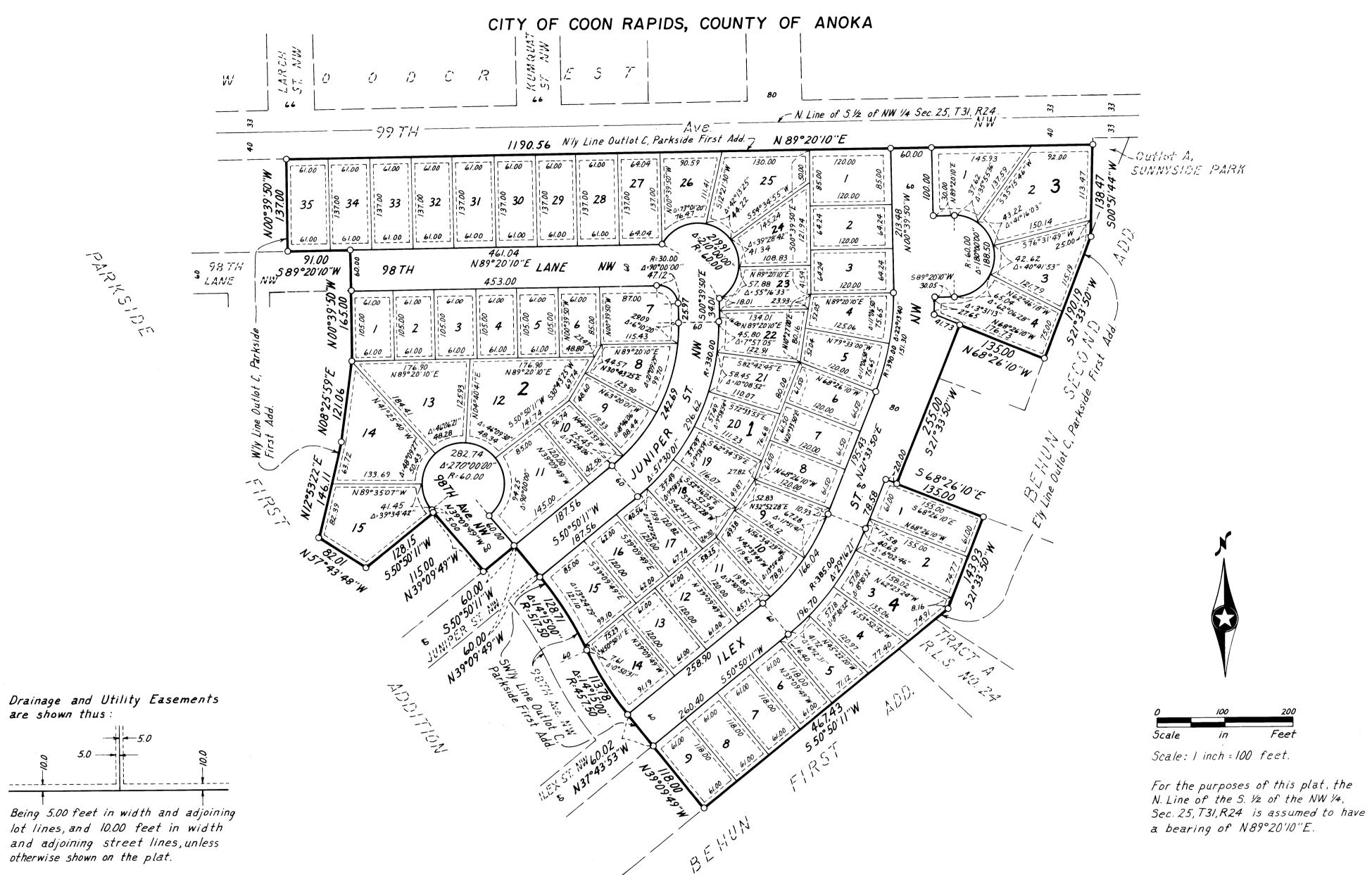
BENNETT RINGROSE WOLSFELD. JARVIS. GARDNER. INC







## PARKSIDE SECOND ADDITION



O Denotes iron monument

