

6

## BOOK # 61 ADS PAGE 48 THE LAKES OF RADISSON TENTH ADDITION

as druy lead jee

Courses and compared and the second s

KNOW ALL MEN BY THESE PRESENTS: That Main Street 1000, LLC, a Minnesota limited liability company, owner, and Village Bank, a Minnesota corporation, mortgagee of the following described property situated in the County of Anoka, State of Minnesota, to wit:

Outlot A. THE LAKES OF RADISSON SIXTH ADDITION AND

Outlot B. THE LAKES OF RADISSON SIXTH ADDITION

Have caused the same to be surveyed and platted as THE LAKES OF RADISSON TENTH ADDITION and do hereby donate and dedicate to the public for public use forever the drainage and utility easements as shown on this plat. In witness whereof said Main Street 1000, LLC, a Minnesota limited liability company, has caused these presents to be signed by its proper officer this /3<sup>th</sup> day of \_\_\_\_\_\_, 200<u>4</u>, and in witness whereof said Village Bank, a Minnesota corporation, has caused 

MAIN STREET 1000, LLC

Anthony J. Emmerich, as Chief Manager


STATE OF MINNESOTA COUNTY OF <u>Anoka</u>

as chief manager of Main Street 1000, LLC, a Minnesota limited liability company, on behalf of said company.



STATE OF MINNESOTA COUNTY OF anoka


The foregoing instrument was acknowledged before me this 16th day of July\_\_\_\_, 2004 by Lawrence J. Schminski as president of Village Bank, a Minnesota corporation, on behalf of said corporation.



I hereby certify that I have surveyed and platted the property described on this plat as THE LAKES OF RADISSON TENTH ADDITION; that this plat is a correct representation of the survey; that all distances are correctly shown on the plat in feet and hundredths of a foot; that all monuments have been correctly placed in the ground as shown or will be placed as required by the local governmental unit; that the outside boundary lines are correctly designated on the plat; and that there are no wetlands, in accordance with section 505.02 Subdivision 1, or public highways to be designated other than as shown.

STATE OF MINNESOTA COUNTY OF ANOKA

Land Surveyor Minnesota License No. 20595.



BLAINE, MINNESOTA

This plat of THE LAKES OF RADISSON TENTH ADDITION was approved by the City Council of the City of Blaine, Minnesota, at a regular meeting thereof held this 40 day of Muran, 2004. If applicable, the written comments and recommendations of the Commissioner of Transportation and the County Highway Engineer have been received by the City or the prescribed 30 day period has elapsed without receipt of such comments and recommendations, as provided by Minnesota Statutes 505.03, Section 2.

Checked and approved this <u>16</u>74 day of <u>Jsly</u> RCH 2004092833 \$ 55.00

CITY OF BLAINE COUNTY OF ANOKA SECS. 9 & 10, TWP. 31, RNG. 23

VILLAGE BANK

m

Lawrence J. Schminski, as President

Repecco a. Banne Notary Public, <u>*Olnoko</u>, County, Minnesota</u>* My Commission Expires January 31, 2005

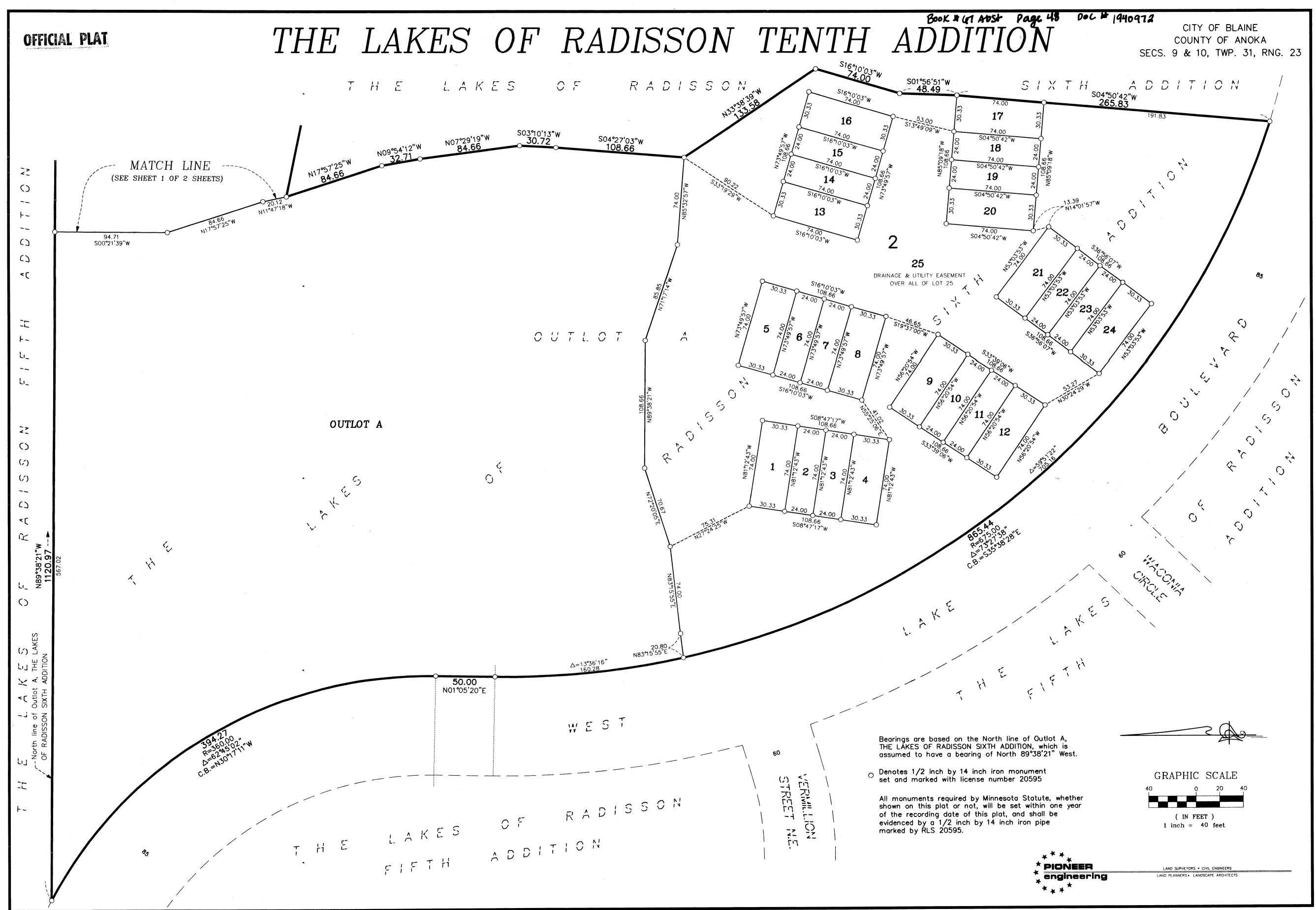
Chekecca a. Baual Notary Public, <u>Onska</u>, County, Minnesota My Commission Expires January 31, 2005

Kohr Terrence E. Rothenbacher, Land Surveyor Minnesota License Number 20595

The foregoing instrument was acknowledged before me this 28<sup>44</sup> day of <u>TUNE</u>, 200<u>4</u> by Terrence E. Rothenbacher

Notary Public, Anora, County, Minnes My Commission Expires January 31, 2005

, Mayor	By: Jane M. Sarpoo	, Clerk
	By: <u>Larry D. Hoium by Ch</u> Anoka County Surveyor	leo F. Sutyn Oeputy



,## \*\*