

KNOW ALL MEN BY THESE PRESENTS: That A & R Development, Inc., a Minnesota corporation, contract purchaser, and Fred Armstrong and Alice Armstrong, his wife, owners of the following described property situate in the County of Anoka, State of Minnesota, to wit:

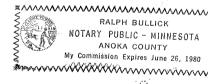
The Northeast Quarter of the Northwest Quarter in Section 17, Township 32, Range 25.

Has caused the same to be surveyed and platted as WOODLAWN ESTATES and do hereby donate and dedicate to the public for the public use forever the avenues, streets, circle, lane, court, and the drainage and utility easement as shown on the plat. In witness whereof said A & R Development, Inc. has caused these presents to be signed by its proper officers and its corporate seal to be hereunto affixed this <u>674</u> day of <u>August</u> A.D. 1973. Also in witness whereof said Fred Armstrong and Alice Armstrong, his wife, have hereunto set their hands this <u>674</u> day of <u>August</u> A.D. 1973.

In presence of:

Cupter Aluna and folgh billick Cupter I aklow and Balgelikullick Richard H. Churrier and Rolph Eullick Lichard H. Churrier and Rolph Eullick

State of Minnesota County of Anoka Albert R. Bullick and Ralph D. Williams, Jr., to me personally known, who being by me duly sworn, did say that they are President and Vice President, respectively, of A & R Development, Inc., the corporation named in the foregoing instrument, that the seal affixed to said instru-ment is the corporate seal of said corporation, that said instrument was signed and sealed in behalf of said corporation by authority of its Board of Directors and said Albert R. Bullick and Ralph D. Williams, Jr. acknowledged said instrument to be the free act and deed of said corporation. corporation.



State of Minnesota County of Anoka

own free act and deed.

RALPH BULLICK NOTARY PUBLIC - MINNESOTA ANOKA COUNTY My Commission Expires June 26, 1980

CHERRIER WINTER & ASSOCIATES INC.

**REGISTERED PROFESSIONAL • LAND SURVEYORS** 

## WOODLAWN

A & R Development, Inc.

Albert R. Bullick, Pr Ralph D. Williams, Jr., Vice

Notary Public, Anoka County, Minnesota My commission expires June 16. 1980

On this day of *Hregust* A.D. 1973, before me, a N Public, within and for said County and State, personally appeared A.D. 1973, before me, a Notary Fred Armstrong and Alice Armstrong, his wife, to me personally known to be the persons described in the foregoing instrument and acknowledge that they executed the same as their

Public, Anoka County, Minnesota My commission expires June 26, 1980

Recommended for approval this \_\_\_\_\_ day of \_\_\_\_\_ A.D. 1973.

ESTATES

6: A Luncheim Highway Engineer, Anoka County, day of May A.D. This plat was approved as to form and execution on this \_\_\_\_\_ Assi County Attorney, Anoka County, Minnesota day of A---This plat was checked and approved on this John M. Onderen ounty Surveyor, Anoka County, Minnesota This plat was approved and accepted by the Board of County Commissioners of the County of Anoka, State of Minnesota at a regular meeting held this  $10^{44}$  day of 0 < 70 A.D. 1973. Charles R. Lefebre Dunty Auditor By nancy C. auspie Dapu I hereby certify that I have surveyed and platted the property described on this plat as WOODLAWN ESTATES, that this plat is a correct representation of said survey, that all distances are correctly shown on the plat in feet and hundredths of a foot, that the monuments have been correctly placed in the ground as shown on the plat, and that the outside boundary lines are correctly designated on said plat. ichard 7. Cherries Richard H. Cherrier Land Surveyor, Minn. Reg. No. 9064 State of Minnesota County of Hennepin The surveyor's certificate was subscribed and sworn to before me. a Notary Public, within and for said County and State, on this \_\_\_ day of <u>August</u> A.D. 1973. 3 r.d JAMES M. WINTER NOTARY PUBLIC - MINNESOTAR Notary Public, Hennepin County, Minnesota C.C. HENNEPIN COUNTY My commission expires March 12, 1980 This plat of WOODLAWN ESTATES was approved by the Town Board of the Township of Ramsey at a regular meeting held this \_\_\_\_\_\_ day of \_\_\_\_\_\_ A.D. 1973. THIS PLAT OF WOODLAWN ESTATES WAS APPROVED BY THE PLANNING COMMISSION OF THE TOWNSHIP OF RAMSEY AT A REGULAR MEETING HELD THIS G the DAY OF Queent A.D. 1973. SIGNED: Lory R Réiman CHAIRMAN ATTEST: Costric L. Lory SECRETARY "NO DELINQUENT TAXES AND TRANSFER ENTERED"

6.28×-

Auditor, Anoka County

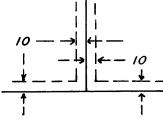
① 99640 岡川と口74 -

409108 UFFICE OF REGISTER OF DEEDS STATE OF MINNESOTA, COUNTY OF ANOKA I hereby certify that the within instru ment was filed in this office for record on the \_\_\_\_\_day of MAY 1 0 1974.A.D., 195\_\_\_\_ at 4:30 o'clock P. M., and was duly recorded in book\_16 of Plate page\_\_\_\_ Ted J. Omdahl By margaret Russell seput SHEET I OF 2 SHEETS





SCALE: I INCH = 100 FEET BEARINGS SHOWN ARE ASSUMED O-DENOTES IRON MONUMENT

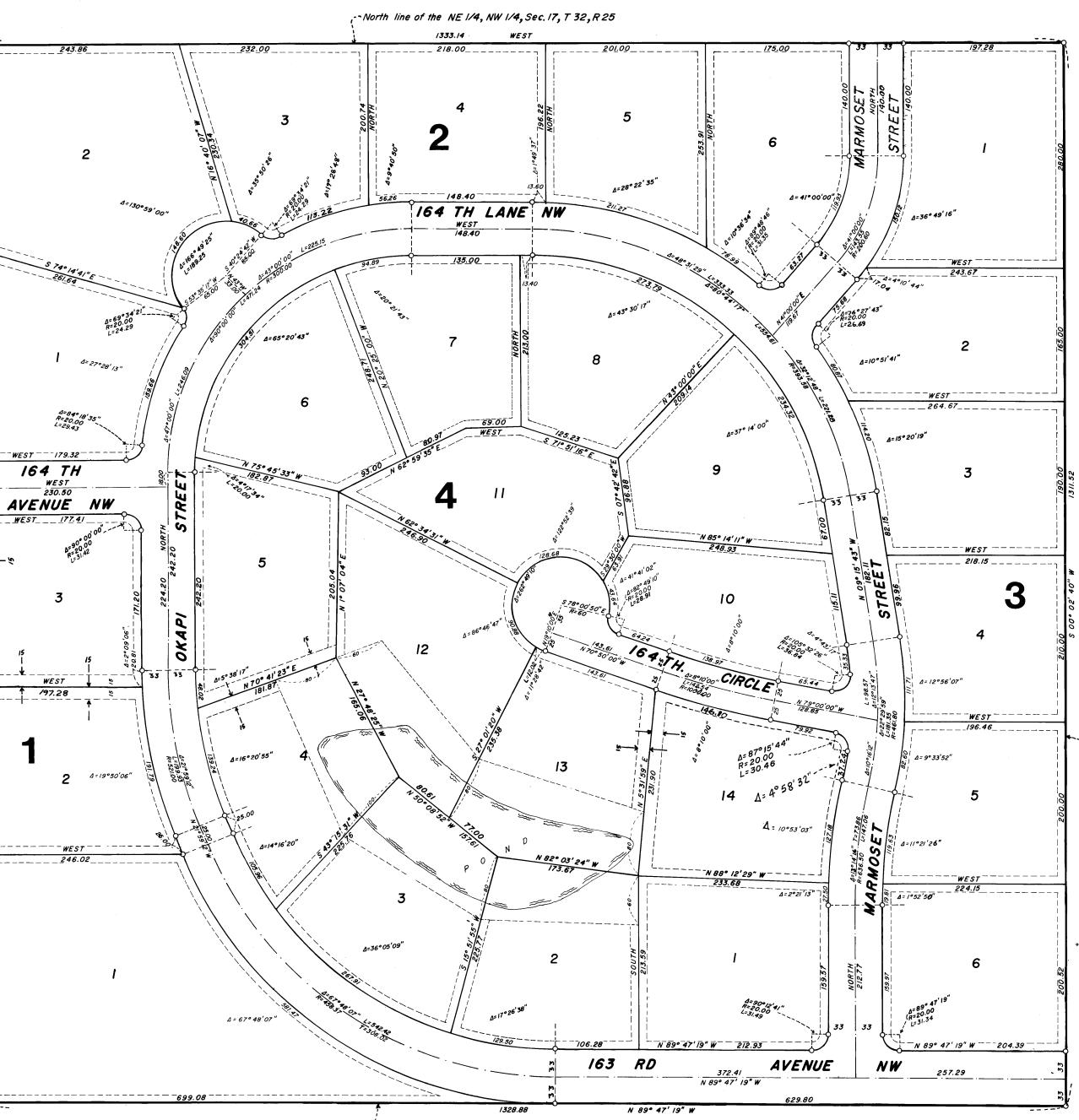


Drainage and utility easements denoted by dashed lines being parallel with and IO feet on each side of lot lings, unless otherwise indicated.

## CHERRIER WINTER & ASSOCIATES INC.

REGISTERED PROFESSIONAL • LAND SURVEYORS

## WOODLAWN ESTATES



South line of the NE 1/4, NW 1/4, Sec. 17, T 32, R 25

SHEET 2 OF 2 SHEETS